

## Development of a pre-operational forecast system for Mississippi Sound and Bight in the northern Gulf of Mexico

M. Kemal Cambazoglu Brandy Armstrong Jerry Wiggert

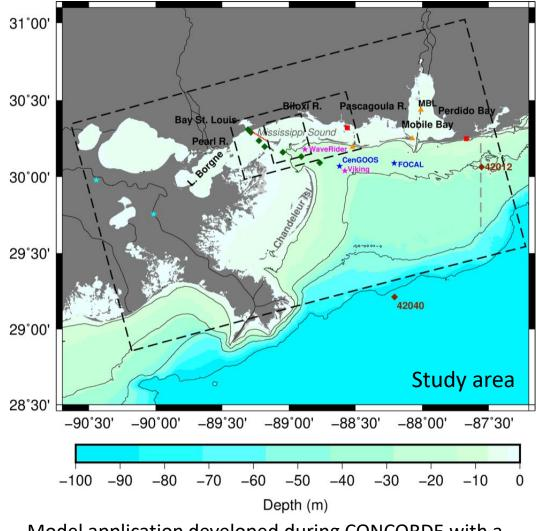
Division of Marine Science School of Ocean Science and Engineering The University of Southern Mississippi

> 8th meeting of the COSS-TT: International Coordination Meeting Theme II: Coastal and Regional (pre-)operational ocean forecasting systems and applications April 12-13, 2022 - Online

Photo by Silas Baisch on Unsplash

### THE UNIVERSITY OF SOUTHERN MISSISSIPPI

## USM Studies in Mississippi Bight

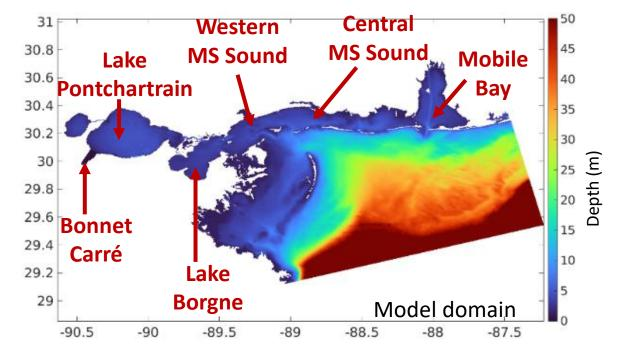


Model application developed during CONCORDE with a domain covering Louisiana, Mississippi and Alabama waters

Modeling + Field Measurements + Remote Sensing in Mississippi Bight:

- Ocean Color Data
- H/F Radar Measurements
- Autonomous Sampling
- Monitoring and Field Measurement Stations
- Numerical Modeling

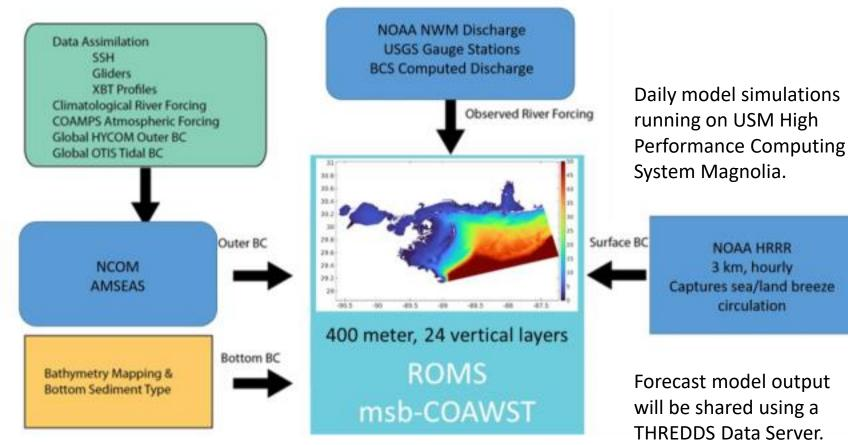
Development of a COAWST application within Mississippi Bight using ROMS, WW3/SWAN, WRF, CSTM and BGC in a nested approach



An application of **COAWST** (Coupled Ocean Atmosphere Wave Sediment Transport Modeling System) is used in Mississippi Bight.

### THE UNIVERSITY OF SOUTHERN MISSISSIPPI.

## Pre-operational Forecast System

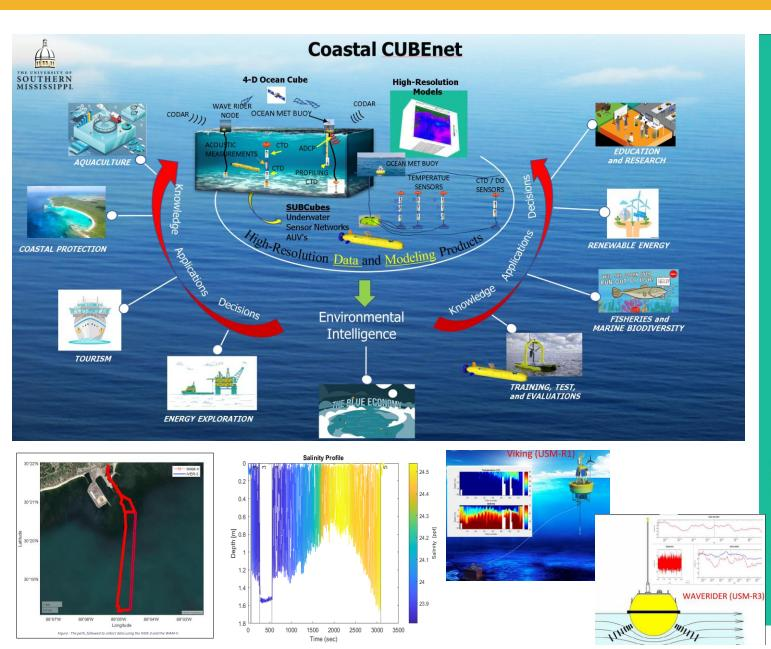


- Daily river forcing from USGSgages for near-real time hindcast (last 24 hrs)
- Hourly river forcing from National Water Model forecasts for preoperational forecast model (24-hr forecast)
- Open Boundary Conditions from NCOM-AMSEAS (3-hrly, 1/30°) for temperature, salinity, velocities and sea surface height
- Surface atmospheric forcing from NOAA-HRRR (WRF) (hourly, 3-km resolution)
- Hourly model output

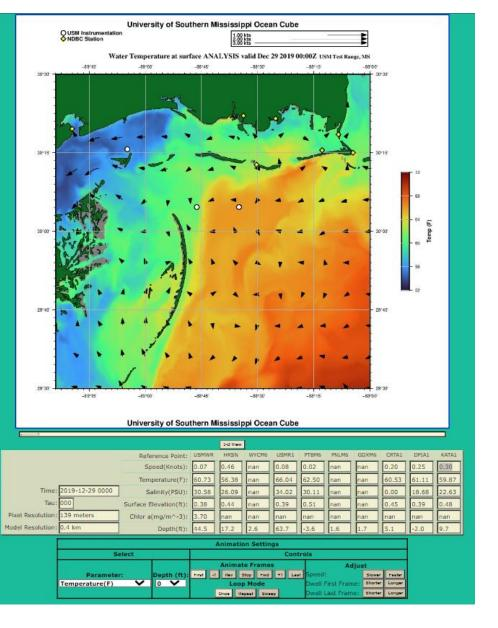
Our modeling system can be applied to study:

- Onset / Duration of coastal hypoxia and its impact on marine ecosystem / fisheries
- Impact of flooding / river diversions on oyster reef habitat
- Effects of coastal restoration projects on sediment budgets that have implications for shipping channel maintenance
- Coastal / estuarine transport pathways, and shoreline incursions, for particulate and dissolved material (e.g., pollutants)
- Adaptive sampling during scientific research cruises

## Data Fusion with field measurements within CUBEnet

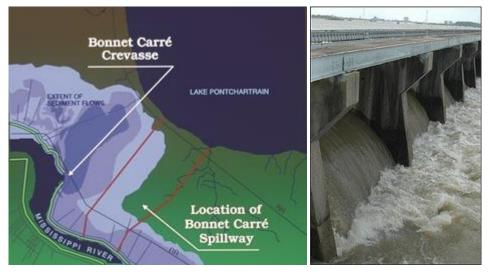


THE UNIVERSITY OF SOUTHERN MISSISSIPPI.



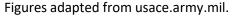
#### THE UNIVERSITY OF SOUTHERN MISSISSIPPI.

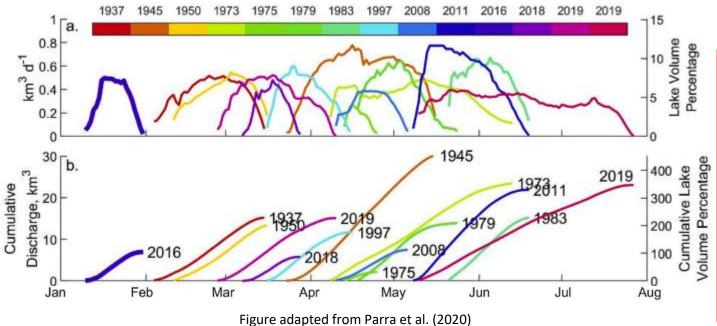
## Application example: Bonnet Carré Spillway



Bonnet Carré Spillway is the last flood defense structure on MS River diverting Mississippi River waters into Lake Pontchartrain at a capacity of 250000 cfs.

Spillway opened 3 years consecutively in 2018, 2019 and 2020. The 2019 double spillway opening was unprecedented in length and total discharge resulting in toxic algal blooms and 100% mortality of Mississippi Sound shellfisheries at many locations.





## **2019 openings combined introduced the largest cumulative freshwater volume from the MS River.**

Spillway opening impacts on:

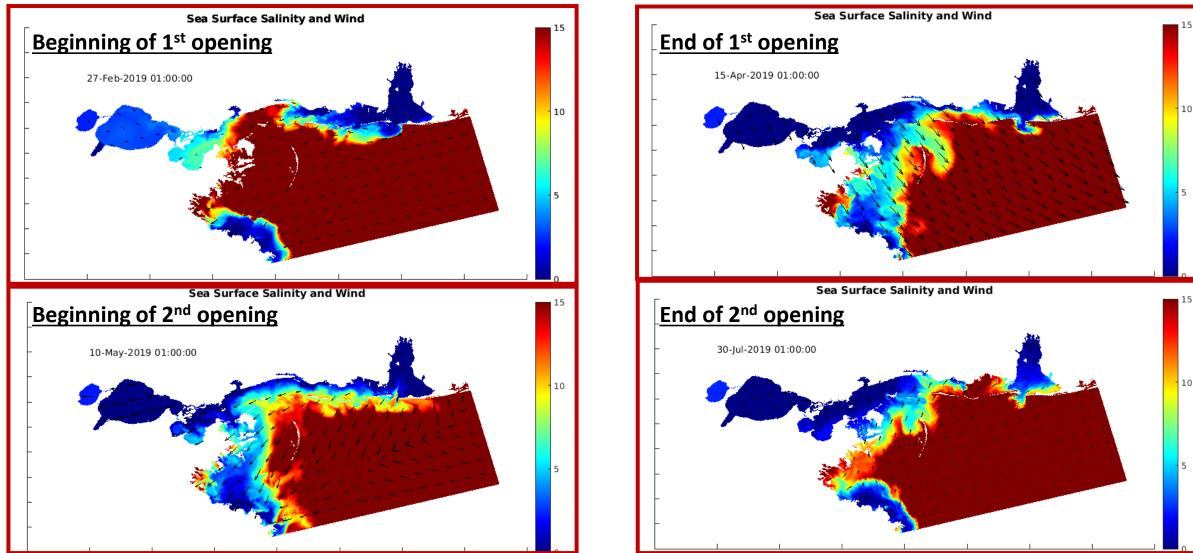
Water quality within the shallow estuarine systems; HAB formations; Onset of Hypoxia; Marine mammal mortalities; Beach closures; **Fisheries sustainability, specifically shellfisheries/oysters** 

Understanding where diverted waters and rivers flow to and why is imperative for managing marine ecosystems.

### Application Example: Forecasting impacts of Bonnet Carré Spillway

Back-to-Back Openings of Bonnet Carré Spillway in 2019 : 1<sup>st</sup> opening: February 27 to April 11 ; 2<sup>nd</sup> opening: May 10 to July 27 Mississippi Sound did not have enough time to bounce back because of the limited time duration in between both openings. Overall, The estuarine system remained under low salinity pressure for about 5 months (March 2019 to August 2019).

THE UNIVERSITY OF SOUTHERN MISSISSIPPI.

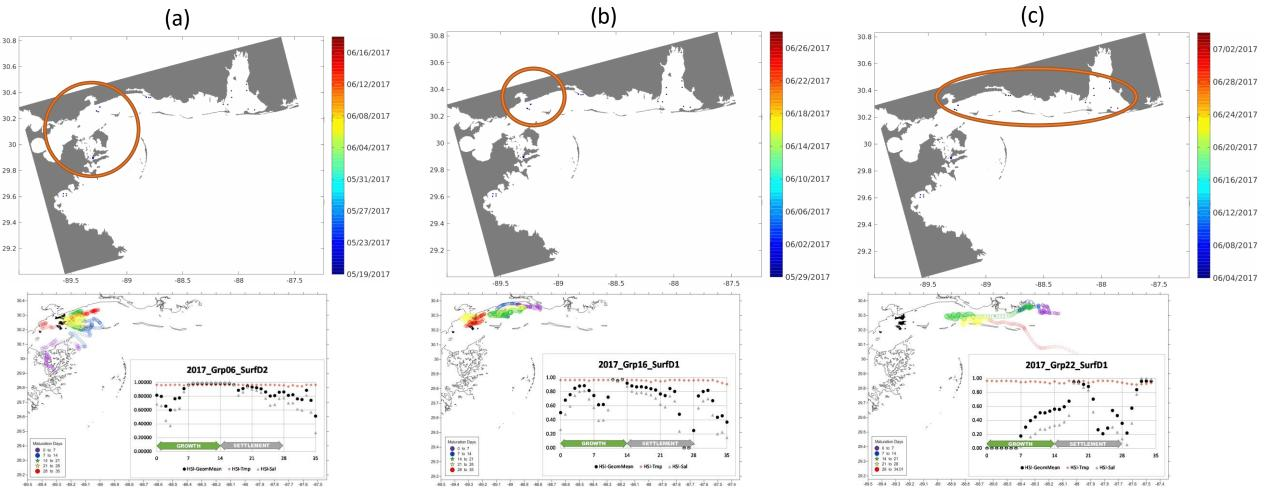


#### THE UNIVERSITY OF SOUTHERN MISSISSIPPI.

**Oyster larvae are tracked** as the model simulation is conducted. Drifters released from **known oyster spawning locations** (i.e. reefs in MS, AL, LA waters) and **tracked for 30-days, moving horizontally and vertically** at the model time step. We observe;

- interaction between reefs located in inter-state waters indicating the connectivity of reefs. (a & c)

- self-seeding of reefs in Western Mississippi Sound is also observed. (b)



## Application example: Forecasting Oyster Larval Transport

Mississippi Based RESTORE Act Center of Excellence

## Application example: Estuarine-shelf exchange and onset of hypoxia

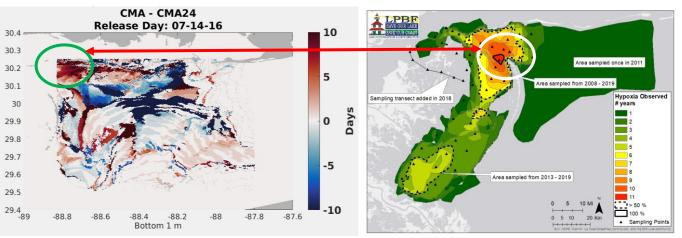
**Diurnal Sea Breeze** Captured in atmospheric forcing has demonstrable impacts on:

• Estuarine plume dynamics

THE UNIVERSITY OF SOUTHERN MISSISSIPPI.

- Estuarine inner shelf planktonic exchange
- Inner shelf flushing times

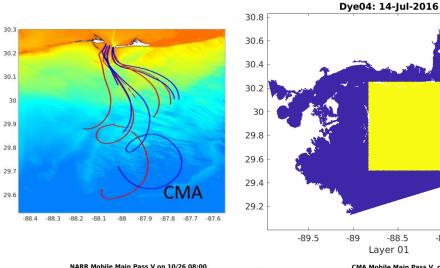
Implications for hypoxia onset / evolution

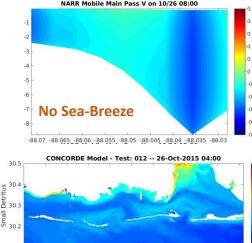


Modeling efforts are needed to further understand the biophysical interconnections that contribute to the development of hypoxia.

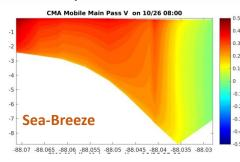
Circulation studies can reveal how flushing times could play a part in the onset / persistence of summertime hypoxia, DO distribution, and submarine groundwater discharge redistribution patterns and time scales.

High resolution surface boundary conditions enable the model to better represent local circulation, connectivity, residence times and material exchange between the Mississippi Sound and Bight.





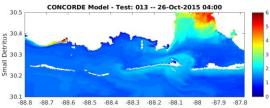




-88

-87.5

0.6





## Project partners and funding agencies









Mississippi Based RESTORE Act Center of Excellence

# THANK YOU!

kemal.cambazoglu@usm.edu

brandy.armstrong@usm.edu

jerry.wiggert@usm.edu







